


Air Traffic coverage service plot by Radio Mobile Software





Backgro und

Aerothai Ground to Air Communication

Site installation/Location RCAG Area APPROACH Control

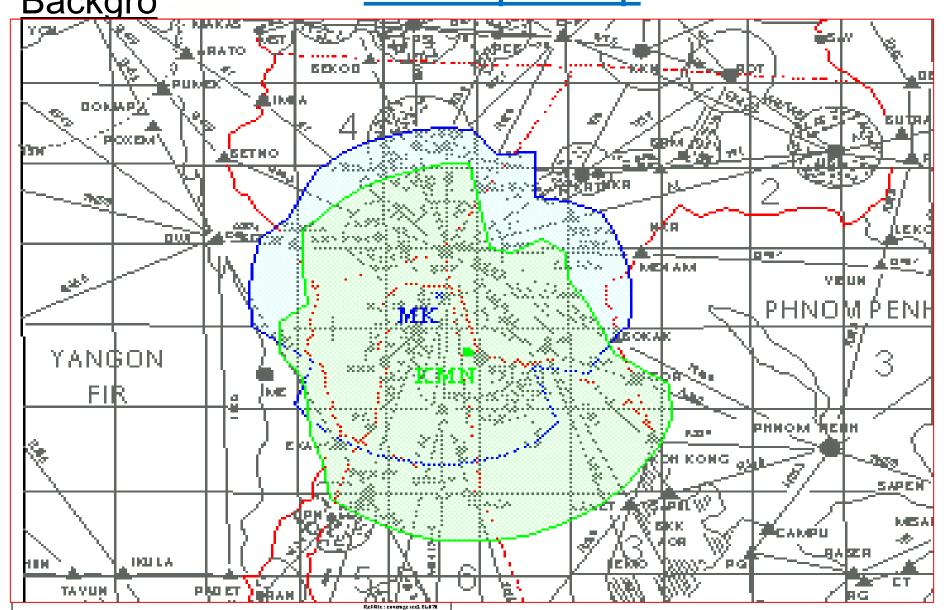
Service Area

Manual Plot



Backgro

Manual plot map





<u>Purpose</u>



 For calculate air service area to make decision to install radio remote site.



Reduced time to make a map by manual plot.

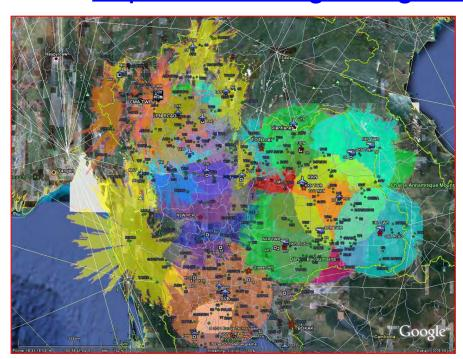


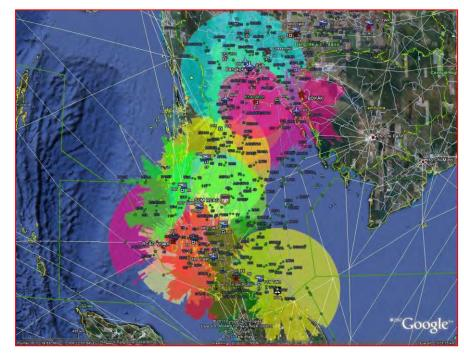
 To make more reliability of map data by using geographic data from satellite.



tware Radio Mobile

- Software "Radio Mobile" is Freeware by Roger Coudé (VE2DBE)
- From http://www.g3tvu.co.uk/Radio_Mobile_Setup.zip
- Elevation Map <u>http://srtm.csi.cgiar.org/SELECTION/inputCoord.asp</u>

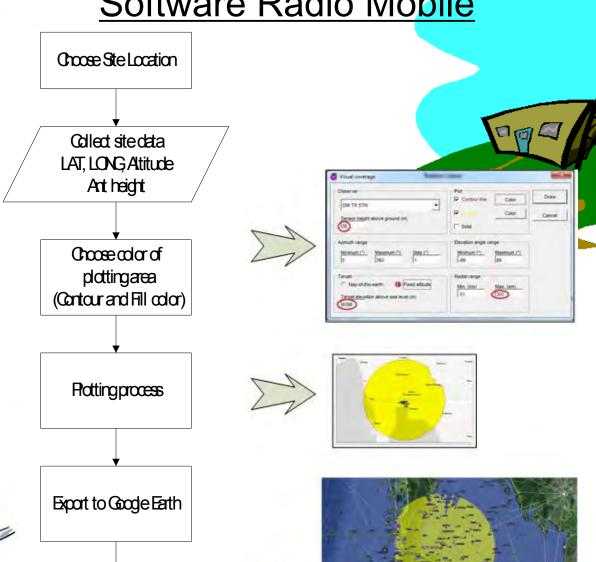






บริษัท วิกษการเงินสะสนโรย ที่หรือ

Software Radio Mobile

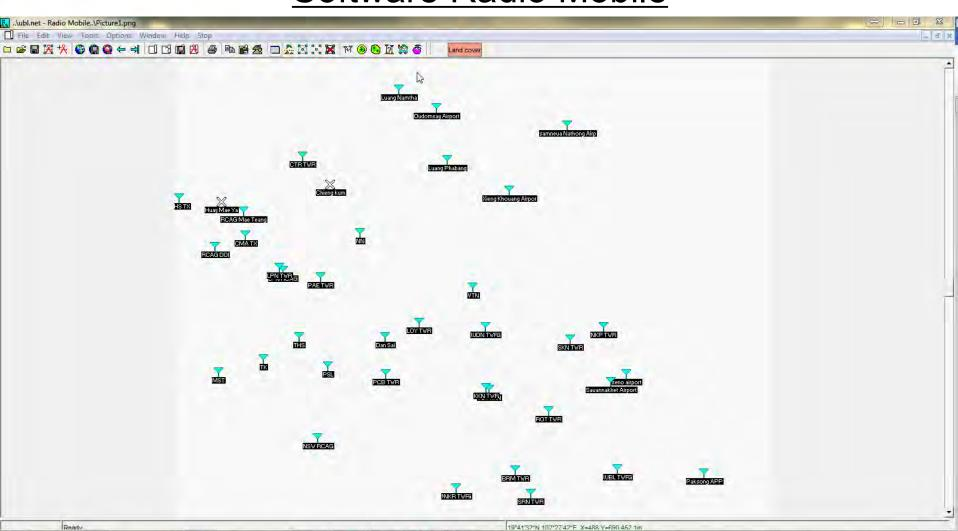


15476-34dg fotosearch.com

Finished

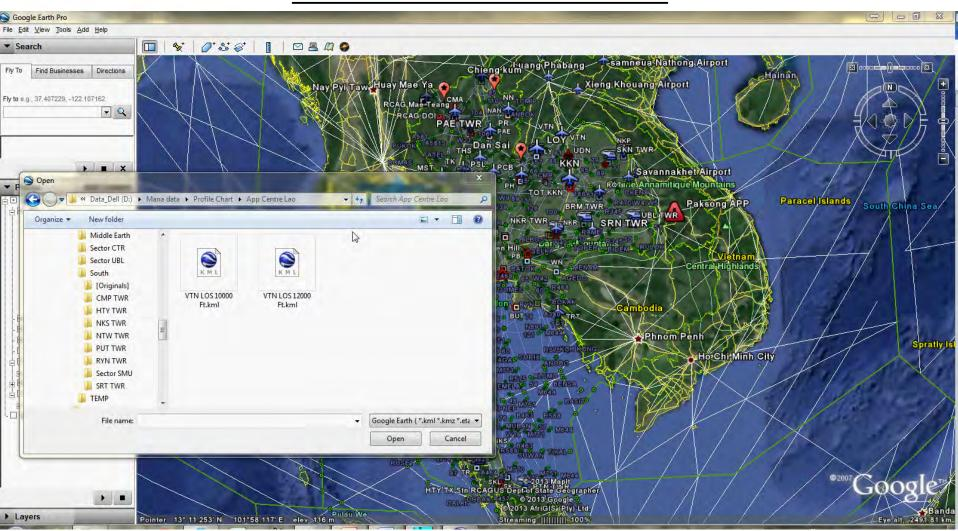


Software Radio Mobile

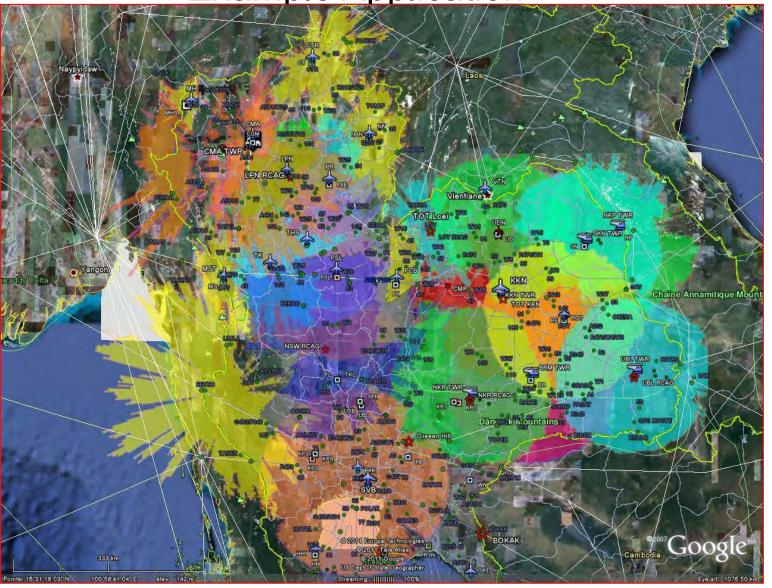




Software Radio Mobile





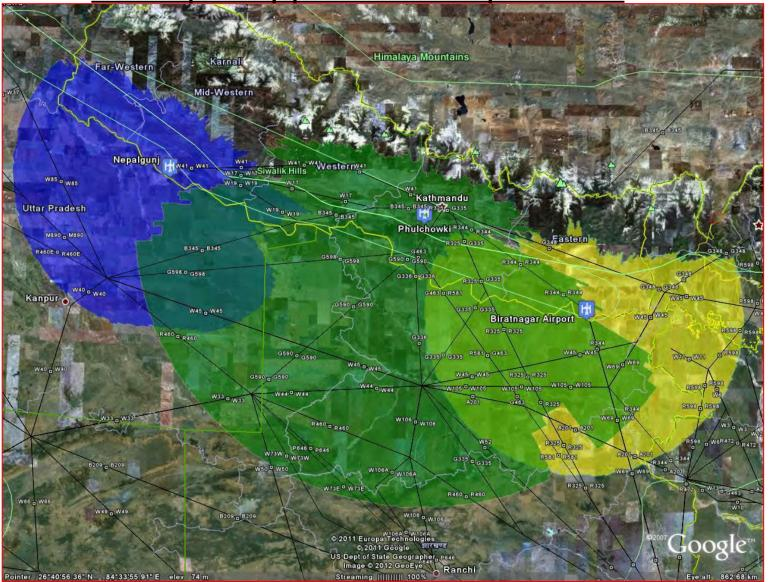


Plot Coverage for FIAS Project



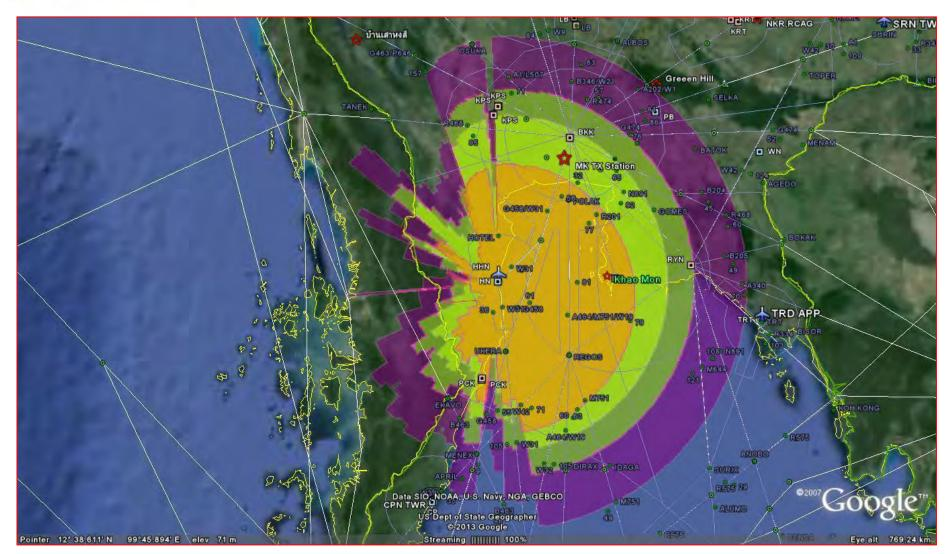
ušim Snuntsüuminds unifinir finns

Example Application Nepal TMA



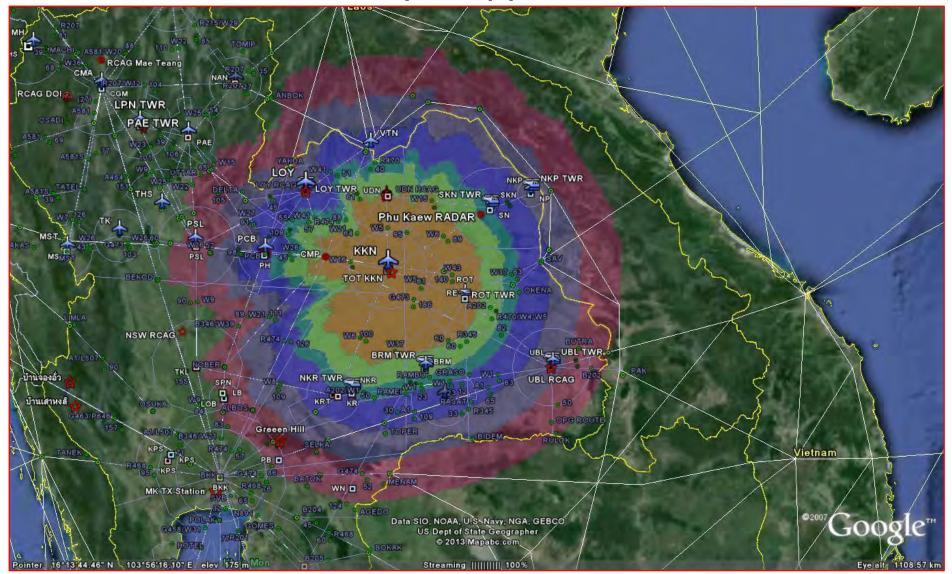
<u>การ Plot Coverage โครงการ Nepal TIA ของกองธุรกิจ</u>





Plot Coverage for Huahin APPROACH Control





Plot Coverage for Konkean RCAG AREA Control





Plot Coverage of LAOS Approach control (2014)



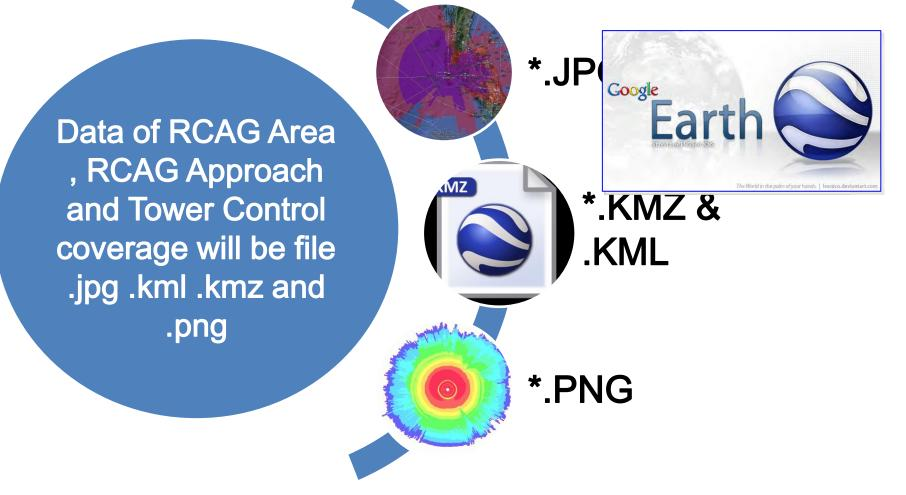
Data publishing

The full plotting map of approach and area control in Thailand are sharing on https://app.box.com/s/bec2q44rbdywawcx1rjd





Data publishing





Problem and solution

Freeware (Complicated Setting)

Single source map download

Error
Plotting / Cannot add terrain







Conclusions

Reduce cost to buying software

Display air traffic control area



Data has more reliability, proven by real usage

Reduce engineer working time

Applied for more application

Improve decision maker for ATC









Q&A

